

MCI OBJECTIVE that NEWSVT
Coventry leachate final disposal even
pretreated will be forever outside
Lake Memphremagog watershed

Lake Champlain watershed has a better capacity to accept leachate from the Coventry site than the Lake Memphremagog basin

NEWSVT Casella in Coventry Vermont

MCI's objectives are clear and simple: remove Newport's municipal waste treatment plant from the list of destinations for the leachate from NEWSVT Coventry even after pretreatment and ensure that the final destination of the leachate be outside the Lake Memphremagog watershed 'in perpetuity'.

MCI presents the following arguments which show that the Lake Champlain watershed is a more appropriate destination for final disposition of the Coventry leachate than the Lake Memphremagog watershed.

Technical arguments: greater treatment capacity in Montpelier than in Newport

The leachate is currently being sent for treatment to the Montpelier waste treatment plant in the Lake Champlain watershed roughly 100 Km (62 miles) from Coventry. The treatment capacity of the Montpelier plant is triple that of the Newport plant. Most of the leachate has been treated in Montpelier since 2005. Leachate was sent to Newport from 1993 to 2004 and then partially from 2010 to 2019. Limitations on arsenic and the organic content have limited the maximum volumes that can be treated during the last period in Newport. Thus, on a technical level, Montpelier is preferable to Newport to better incorporate the leachate, and to reduce the concentration of contaminants in the discharge at the Montpelier plant.

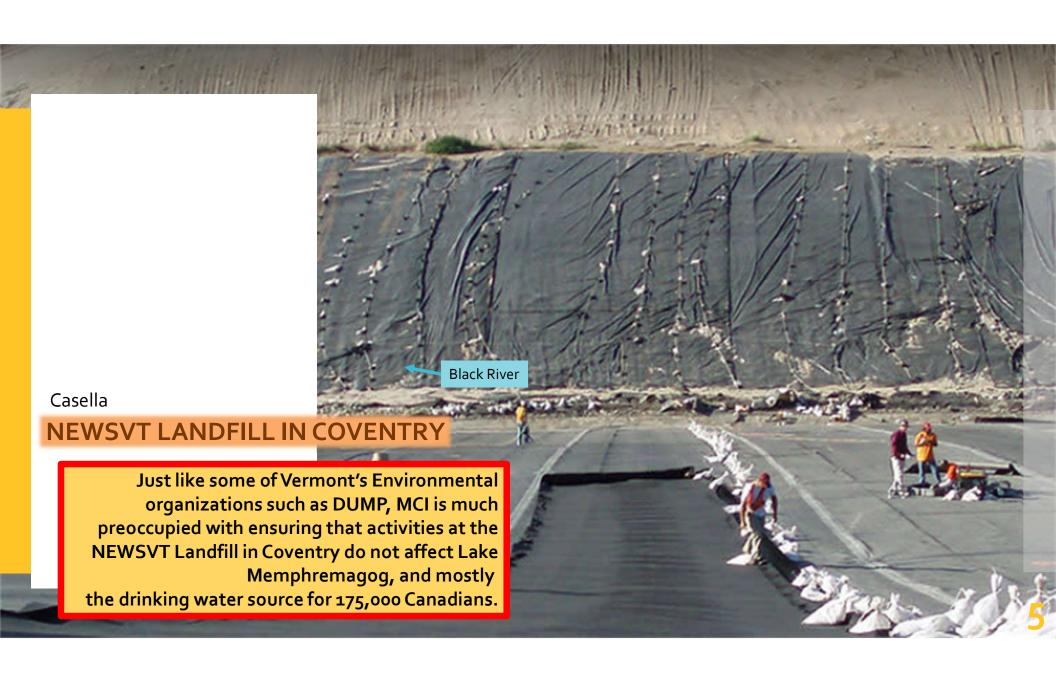
<u>Environmental arguments</u>: Better capacity to incorporate leachate as the flow is higher and the route to the aquatic border is longer

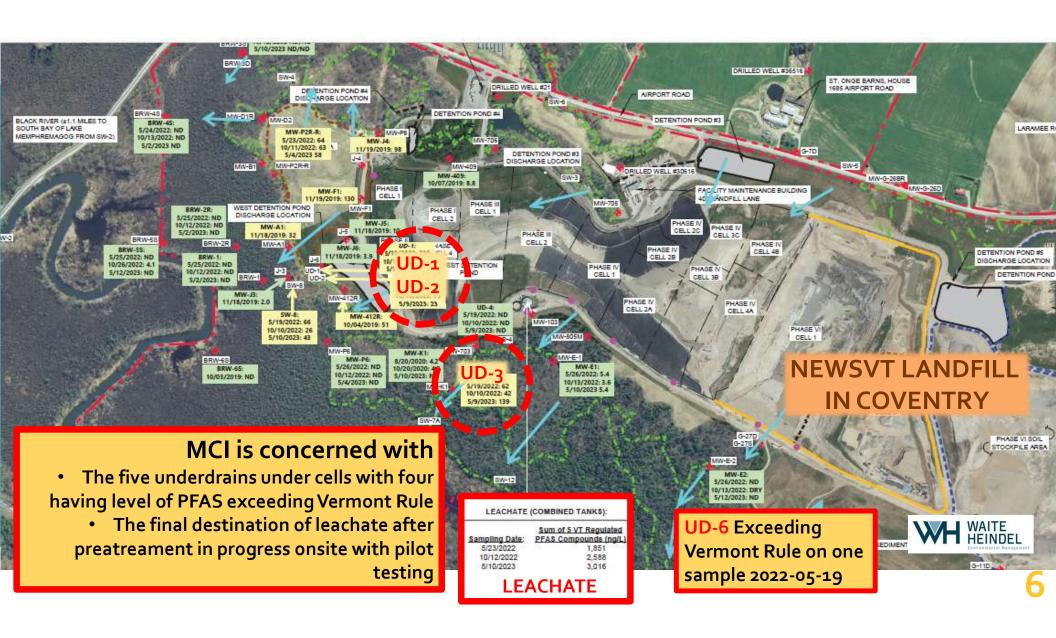
The very long aquatic route in Lake Champlain of more than 170 km (105 miles) before the Canada/US border compared to the rather short distance of 8 km (5 miles) between the Newport plant and the border ensures a greater probability of retaining the contaminants in the American portion of Lake Champlain.

As well, the flow of the Richelieu river is triple that of the Magog river. A better dilution is ensured for the remaining contaminants in the leachate that will reach the aquatic Canada/US border.

<u>Equitable argument</u>: The majority of the garbage sent to Coventry comes from residents of the Lake Champlain basin

The Coventry landfill receives roughly 80% of its garbage from Vermont and the rest from neighbouring states, including New York. More than 95% of the garbage comes from populations and activities outside of the American portion of the Lake Memphremagog watershed. If the American portion of the Lake Memphremagog watershed somehow got stuck with Vermont's only operational solid and other waste landfill site, does it have the obligation to also accept the dumping of leachate, even pretreated, in our surface waters? For equity's sake, shouldn't the leachate definitely be handled by the major generators of the garbage buried at the Coventry landfill, who are outside the Lake Memphremagog watershed and principally in that of Lake Champlain?

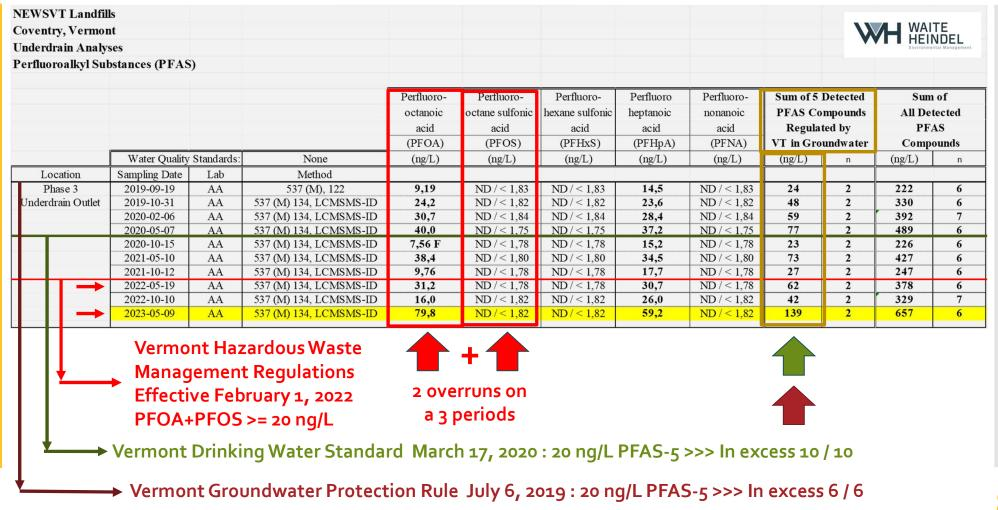




PFAS Vermont Rule & Regulations

Vermont Rule or Regulations PFAS	Vermont Groundwater Protection Rule & Strategy	Vermont Water Supply Rule	Vermont Hazardous Waste Management Regulations	Vermont Surface Water Quality
Adopted	July 6, 2019	March 17, 2020	February 1, 2022	Expected for 2024
Description	Action Level	Maximum Contaminant Level (MCL)	Classified as hazardous wastes	
Value	20 ng/L	20 ng/L	>= 20 ng/L	
PFAS considered	Sum of five PFAS in groundwater • PFOA • PFOS • PFHxS • PFHpA • PFNA	Sum of five PFAS in drinking water PFOA PFOS PFHxS PFHpA PFNA	Sum of two PFAS in liquid wastes • PFOA • PFOS	
Description		Preventive Action Level		
Value		2 ng/L for sum of five PFAS		

UNDERDRAIN UD-3



LEACHATE FROM ABOVE GROUND TANK

NEWSVT Lan	dfills										
Coventry, Verr	nont										_
Combined Lea	chate Analyses								W	WAITE HEINE)FI
Perfluoroalkyl		FAS)								Environmental I	Management
									ļ		
				Perfluoro-	Perfluoro-		Perfluoro-	Perfluoro	Perfluoro-	Sum of 5 Detected PFAS Compounds Regulated by VT in Groundwater	
				octanoic	octane sulfonic	PFOA	hexane sulfonic	heptanoic	nonanoic		
				acid	acid	+	acid	acid	acid		
				(PFOA)	(PFOS)	PFOS	(PFHxS)	(PFHpA)	(PFNA)		
				(ng/L)	(ng/L)	(ng/L)	(ng/L)	(ng/L)	(ng/L)	(ng/L)	n
Location	Sampling Date	Lab	Method								
Combined AST	2018-01-10	SGS	MLA 110	1 850	244	2094	397	748	125	3 364	5
	2019-05-02	TA	537 (mod) QSM 5.1, Table B-15	1 080	127	1207	271	550	63,7	2 092	5
	2019-10-31	AA	537 (M) 134, LCMSMS-ID	1 700	199	1899	427	655	112	3 093	5
	2020-05-19	AA	537 (M) 134, LCMSMS-ID	2 360	336	2696	475	736	219	4 126	5
	2020-10-16	AA	537 (M) 134, LCMSMS-ID	1 680	160	1840	308	768	99,1	3 015	5
	2021-05-18	AA	537 (M) 134, LCMSMS-ID	1 790	220	2010	381	747	118,0	3 256	5
	2021-10-19	AA	537 (M) 134, LCMSMS-ID	1 520	174	1694	387	769	99,7	2 950	5
	2022-05-26	AA	537 (M) 134, LCMSMS-ID	992	90	1082	238	481	50,2	1 851	5
	2022-10-12	AA	537 (M) 134, LCMSMS-ID	1 490	132	1622	286	680	ND / < 100	2 688	4
	2023-05-10	AA	537 (M) 134, LCMSMS-ID	1 710	235	1945	363	619	89,3	3 016	5
				Average	Average	Average	Average	Average	Average	Average	
				1 617	192	1 809	353	675	108	2 945	

Average 3 last periods: 1 550

→ Vermont Hazardous Waste Management Regulations Effective February 1, 2022 PFOA+PFOS >= 20 ng/L



PFOA + PFOS concentration of last 3 periods 1,550 ng/L is 77 times over 20 ng/L

Onsite PFAS Treatment for Underdrain UD-3

<u>Granular Activated Carbon</u> (GAC)

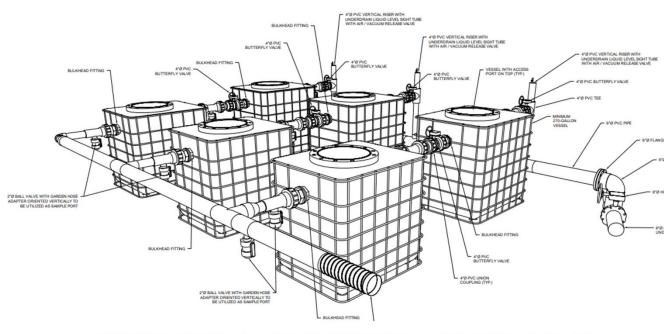
Flow: 5 gpm (7,200 gpd)

Gravity system located at arrival of UD-3 on the ground

Objective PFAS-5 equal or below 2 ng/L, Preventive Action Level of Vermont Water Supply Rule

Replacement of GAC when saturated; spent GAC sent to landfill

Treated water discharge in Black River watershed



PHASE III UNDERDRAIN PFAS TREATMENT SYSTEM ISOMETRIC VIEW

NOT TO SCALE

FOR BIDDING PURPOSES ONLY



Onsite PFAS Pretreatment for Leachate

<u>Surface Active</u> <u>Foam Fractionation</u> (SAFF) from EPOC

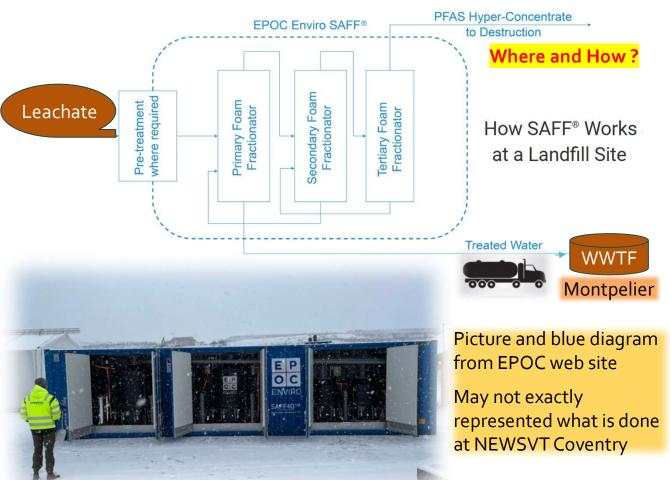
Capacity: 30,000 gpd

Pumping, bubbling to remove PFAS, additional stages to concentrate PFAS

Objective PFAS-5 reduced to ??? [maybe not to be a hazardous liquid waste so PFOA + PFOS <= 20 ng/L]

Concentrate PFAS : destruction or stabilization ???

Pretreated leachate sent to WWTF in Montpelier





The Casella Waste Systems facility in Coventry is seen in January. Northeast Kingdom residents say they're concerned that a new building for PFAS treatment would allow Casella to eventually discharge treated leachate into Lake Memphremagog State officials say they haven't ruled that out.

File photo by Riley Robinson/VTDigger

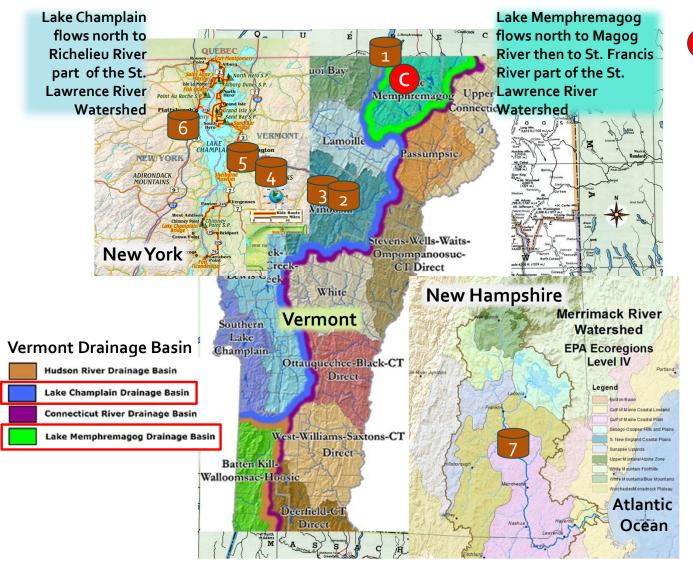
MCI has the same concern as the Northeast **Kingdom residents** that Vermont State officials allow after PFAS pretreatment the discharge of leachate into Lake Memphremagog watershed via **Newport WWTF**

Pretreatment with foam fractionation does not well remove short-chain PFAS.

That is shown from EPOC data from an anony https://epocenviro.com/applications/landfill-leachate/in US

(not Coventry).

- Perfluorohexanoic acid (PFHxA) (C6): 78.10%
- Perfluorobutane sulfonic acid (PFBS) (C4): 35.67%





Agreements to truck leachate to 7 Wastewater Treatment Facilities

Lake Memphremagog Watershed

In Vermont

• 1 Newport 6 miles

Lake Champlain Watershed

In Vermont

- 2 Barre 62 miles
- 3 Montpelier 64 miles
- 4 Essex 70 miles
- 5 Burlington N 78 miles

In New York State

6 Plattsburgh 100 miles

Merrimack River Watershed

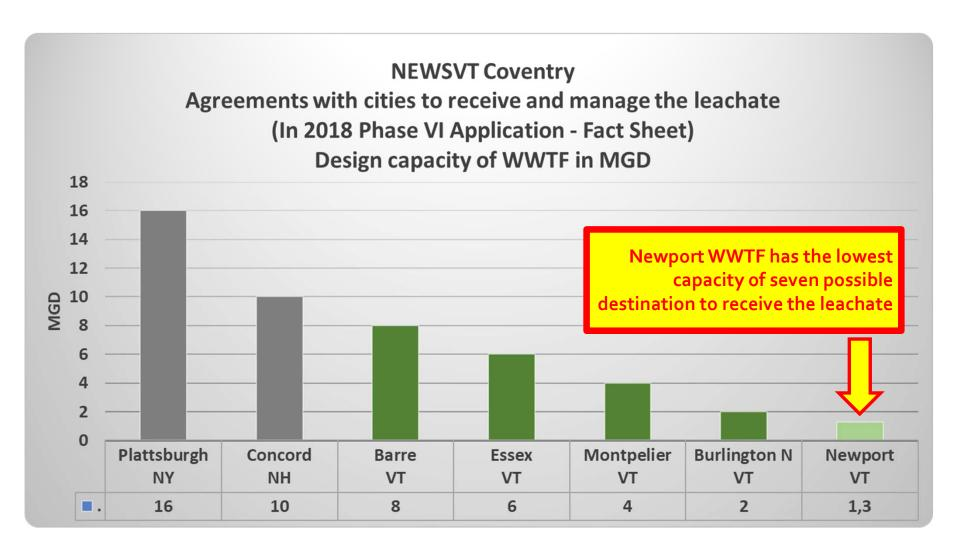
In New Hampshire

7 Concord 150 miles

Wastewater Treatment Facilities approved to received leachate from NEWSVT Coventry

	Newport VT	Barre VT	Montpelier VT	Essex VT	Burlington N VT	Plattsburgh NY	Concord NH
Population	5,500	17,000	8,000	28,000	10,000	20,000	44,000
Design capacity	1.3 MGD	8 MGD	4 MGD	6 MGD	2 MGD	16 MGD	10 MGD
Active Capacity	o.6 MGD		1.8 MGD			6 MGD	4 MGD
Distance from Coventry	6 miles	62 miles	64 miles	70 miles	78 miles	100 miles	150 miles
Watershed	Lake Memphre magog	Lake Champlain	Lake Champlain	Lake Champlain	Lake Champlain	Lake Champlain	Merrimack River
Flow to Canada	yes	yes	yes	yes	yes	yes	NO
Leachate For 30 years 1992-2022	Only from 2009-2019 At reduced volume (1)	?	Most of the time since	?	?	?	?
Total leachate volume since 1992							

<u>Data come many sources and time periods so order of magnitude and not precise value for 2023</u> <u>Note 1</u>: Leachate volume was limited at Newport because of arsenic and organic load



Leachate was sent to Newport from 2009 to 2019, representing a third of the time during period 1992 to 2003

Only a fraction of the leachate was sent to Newport during that period because of arsenic and organic load limitations

For most of the past thirty years, leachate was sent to Montpelier WWTF



Comparative advantage for the disposal of leachate from Coventry in the Lake Champlain watershed rather than the Lake

Memphremagog basi

Wastewater Treatment Facility Flow July 28, 2023 Distance from the treatment facility to the aquatic US/Can border

County population

Lake Champlain watershed

Montpelier 1,8 MGD

Richelieu river 650 m.cu./s

Winooski river Lake Champlain 170 km +

6 counties 404 000

Lake Memphremagog watershed

Newport o,6 MGD

Magog river 195 m.cu./s

Lake Memphremagog 8 km

Orleans County 28 000

Ratio favouring the Lake Champlain watershed to accept leachate







15

Wastewater Treatment Facility

Montpelier 1,8 MGD

Newport o,6 MGD



TECHNICAL ARGUMENT

in favor of Montpelier
WWTF in Lake Champlain
basin to continue to
receive NEWSVT leachate


Approximately 1.8 million gallons

The Montpelier Water Resource Recovery Facility treats approximately 1.8 million gallons of sewage daily.

Water Resource Recovery Facility | Montpelier, VT

www.montpelier-vt.org/174/Water-Resource-Recovery





According to the city of **Newport** web site, the waste treatment facility treats between **500 000 to 600 000 gallons of waste water daily**, even though it is authorized to treat 1,2 million gallons daily.

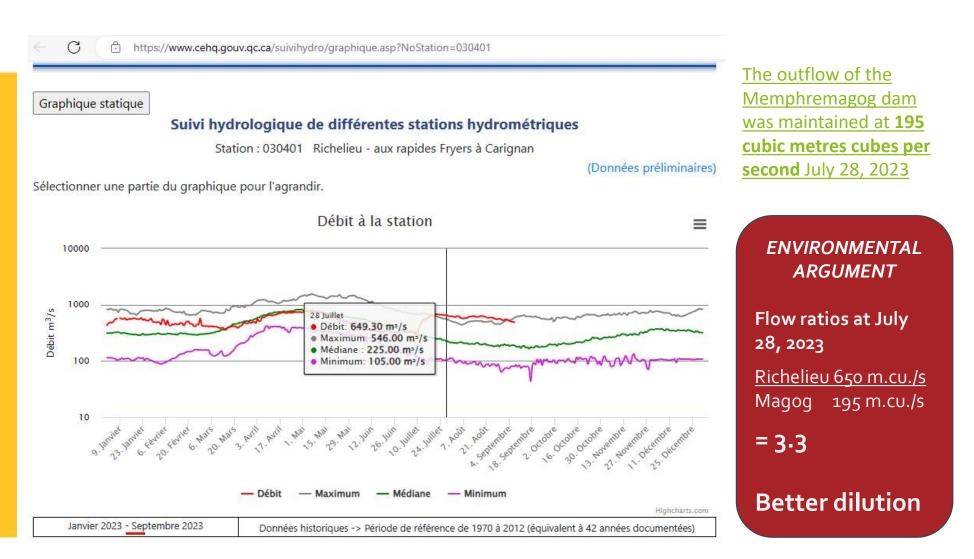
Flow July 28, 2023

Richelieu river 650 m.cu./s

Magog river 195 m.cu./s



ENVIRONMENTAL ARGUMENT in favor of Lake Champlain basin to continue to receive NEWSVT leachate



cehq.gouv.qc.ca/suivihydro/graphique.asp?NoStation=030401

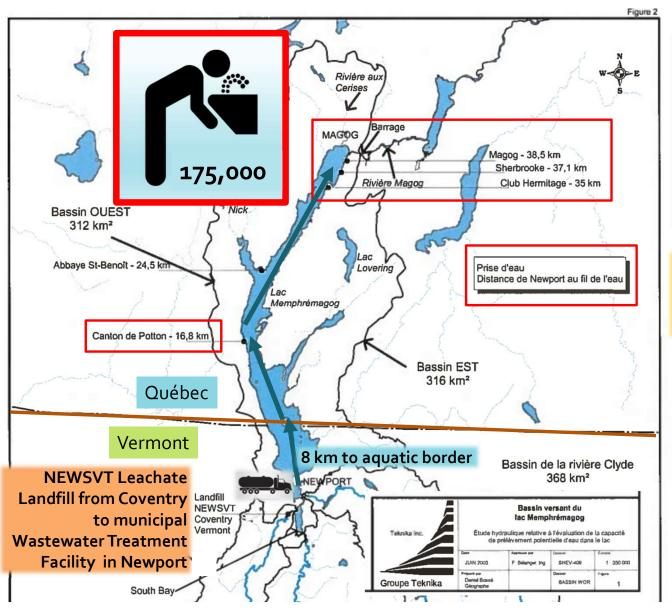
Distance from the treatment facility to the aquatic US/Can border

Winooski river Lake Champlain 170 km +

Lake Memphremagog 8 km



ENVIRONMENTAL ARGUMENT in favor of Lake Champlain basin to continue to receive NEWSVT leachate



Drinking Water

Main Water Intakes in Québec
Distance from Newport

• Canton de Potton : 16,8 km

• Sherbrooke : 37,1 km

• мадод : 38,5 km

Between Newport and the main water intakes in Québec

- Mitigation >> Load Reduction
- Dilution in river and lake volume

Lake Memphremagog Watershed

Lake Champlain Watershed

Drinking Water

Main Water Intakes in Québec

Aquatic distance from Montpelier

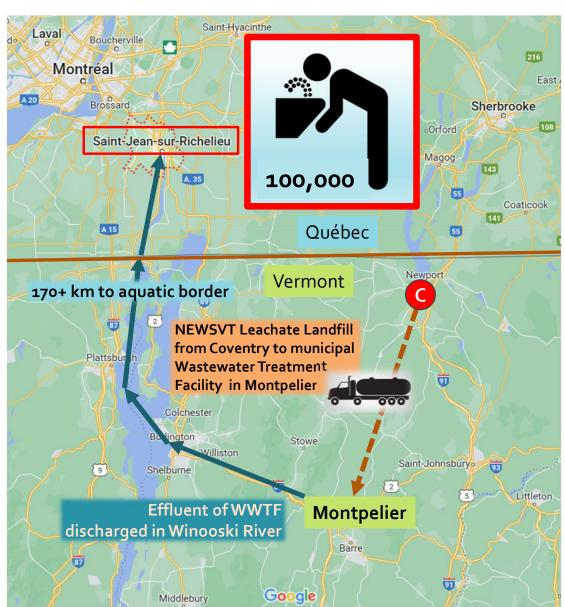
Saint-Jean-sur-Richelieu : 220+ km

ENVIRONMENTAL ARGUMENT

Longer distance in Lake Champlain Watershed before aquatic border:

21 times more than in Lake Memphremagog basin

Increased mitigation with load reduction



County population

6 counties 404 000

Orleans County 28 000



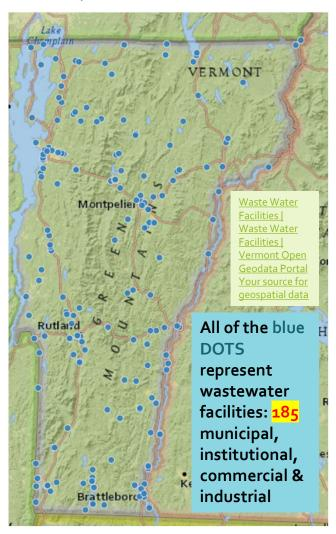
EQUITABLE ARGUMENT

in favor of Lake
Champlain basin
to continue to receive
NEWSVT leachate

The residential solid waste tonnage is proportional to population

VERMONT WASTE WATER FACILITIES

Stay decentralized over time



VERMONT SOLID WASTE LANDFILL

Went from decentralized to monopolistic



In 2023, 1 landfill site for solid waste in operation in Vermont

Since the adoption of the new regulation on solid waste in 1989 in Vermont, sites without membranes have closed.

In 1999, two sites had membranes, Moretown and Coventry. In 2013, Moretown closed following odor problems and groundwater contamination.

From 2013, the Casella

NEWSVT site in Coventry has become the only site in

Vermont to receive solid waste.

Vermont Liquid Sewage Disposal

- The BURDEN is spread along individual and municipalities
 - Septic System for rural people
 - Municipal wastewater treatment facilities

Vermont Solid Waste Disposal

- The BURDEN is transferred to one area of the state in the only landfill in operation located in Coventry
- Some Vermonters' solid waste goes in adjacent states, and adjacent states waste come in Vermont to that one landfill



Vermont Liquid Sewage Disposal

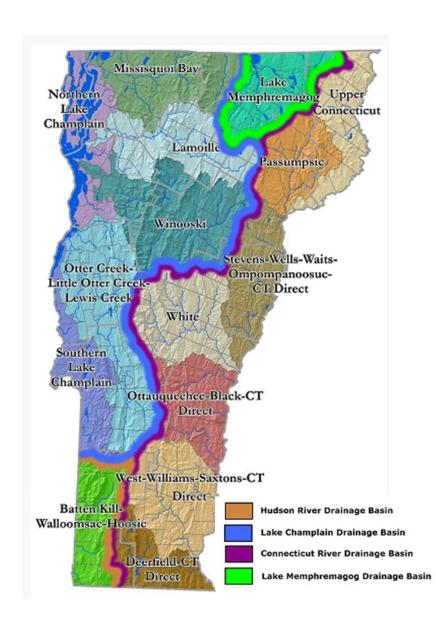
• The **BURDEN** is spread

Vermont Solid Waste Disposal

The BURDEN
is concentrated in Lake
Memphremagog Basin

Lake Memphremagog Watershed



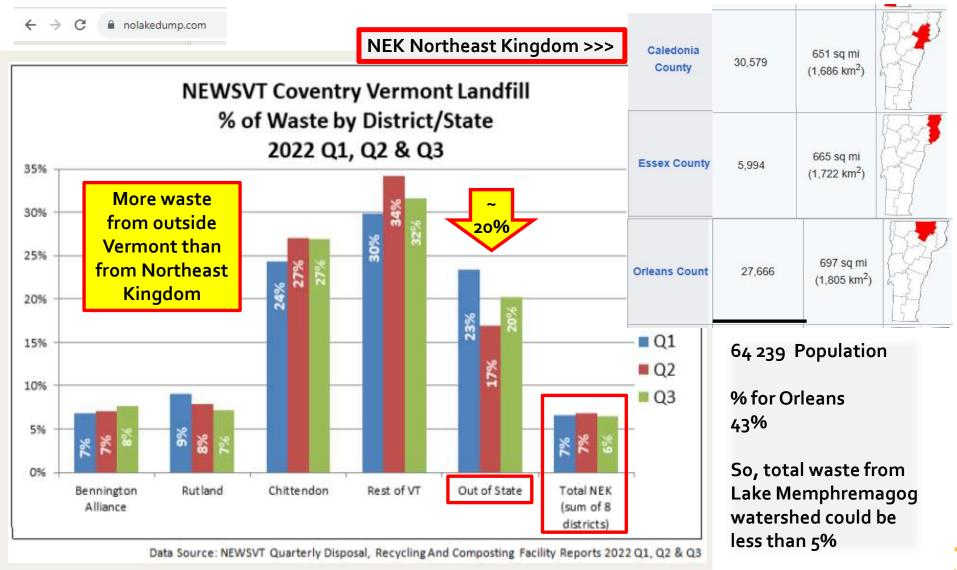


AREA

- Vermont Lake Memphremagog Watershed
 - 1,265km²
- State of Vermont
 - 24,923 km²
- RATIO: 5.1%

POPULATION

- Vermont Lake Memphremagog Watershed
 - ~28,000
- State of Vermont
 - ~647,000
- RATIO: 4.3%



~95%

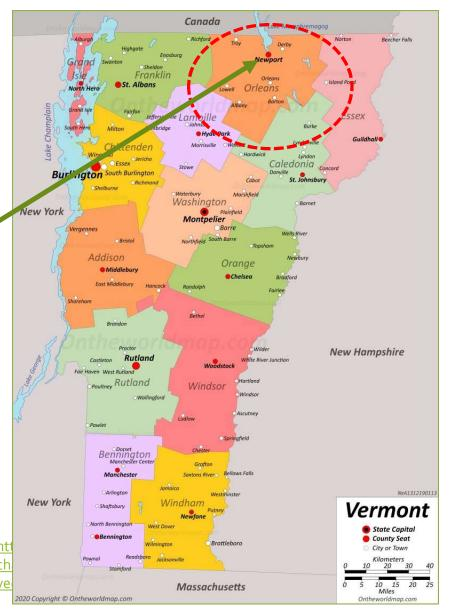
of the solid wastes landfilled at Coventry is coming from outside Lake
Memphremagog watershed

For **1 garbage truck** coming from Lake Memphremagog watershed, **5%**



there are





TOXIC SPECIES

Out of State

For Northeast Kingdom residents, could we say those are







If there were to be one landfill site in Vermont, where would it be best located to minimize trucking?

It would be at the mass center of the solid waste produced.

About 2/3 of Vermonters live in the Lake Champlain basin, so we could say that the mass center must be there, southeast of Burlington, the most populous city and urban area of Vermont.

The Moretown landfill located along highway 89 and the Winooski River between Montpelier and Waterbury was better located being a lot closer from the mass center of solid waste than Coventry located at the outskirts of Vermont's northern border with Canada. It closed in 2013.

Conclusion

Could you put yourself in their shoes?



https://th.bing.com/th/id/OIP.ccsLTMsLBZjGtljmcm8kBQHaCj?pid=ImgDet&rs=1

If we, MCI people sharing Lake Memphremagog watershed with northern Vermonters, put ourselves in their Shoes, we may think this way ... Lake Memphremagog watershed Vermonters talking to Vermonters of another watershed

« You DUMP your garbage in our land It's already enough of a <u>BURDEN</u>
So, bring back your garbage juice »

Vermont Environmental Justice Bill

No. 154 2022 (S.148) Page 6 of 20

No. 154. An act relating to environmental justice in Vermont.

(3) "Environmental justice" means all individuals are afforded equitable

access to and distribution of environmental benefits; equitable distribution of

environmental burdens; and fair and equitable treatment and meaningful

participation in decision-making processes, including the development,

implementation, and enforcement of environmental laws, regulations, and

policies. Environmental justice recognizes the particular needs of individuals

For the people of Vermont living in Lake Memphremagog basin, does having on its territory the only active landfill site for solid waste disposal in Vermont constitute a NOT « equitable distribution of environmental BURDENS »?

Comparative advantage for the disposal of leachate from Coventry in the Lake Champlain watershed rather than the Lake

Memphremagog basi

The equitable,
technical and
environmental choice
The Lake Champlain
watershed

Wastewater Treatment Facility

Flow July 28, 2023 Distance from the treatment facility to the aquatic US/Can border

County population

Lake Champlain watershed

Montpelier 1,8 MGD

Richelieu river 650 m.cu./s

Winooski river Lake Champlain 170 km +

6 counties 404 000

Lake
Memphremagog
watershed

Newport o,6 MGD

Magog river 195 m.cu./s

Lake Memphremagog 8 km

Orleans County 28 000

Ratio favouring the Lake Champlain watershed to accept leachate







15

From the facts presented, isn't the equitable, technical and environmental choice
Lake Champlain basin for continuing to receive NEWSVT
Coventry pretreated leachate?

MCI objectives are simple and clear: to have Newport WWTF removed

«forever»

from the NEWSVT
Coventry list of leachate
destination even after
treatment and have the
leachate final
destination out of Lake
Memphremagog basin

«forever»

What is the state of Vermont's position on MCI's request to completely ban the disposal of raw, pretreated or treated leachate from the NEWSVT Coventry site to the Newport WWTF or elsewhere in the Lake Memphremagog basin?

